



KEENE PHASE 2 | GILBO AVE/RAILROAD SQUARE **DESIGN REVIEW WORKSHOP #2**

DESIGN REVIEW WORKSHOPS -

MARCH

06 WED 3-4:30PM & 5:30-7PM

DESIGN AREA 1: Main St. Streetscape

APRIL

10 WED 3-4:30PM & 5:30-7PM

DESIGN AREA 2: Gilbo Ave./Railroad Sq.

MAY

WED 3-4:30PM & 5:30-7PM DESIGN AREA 3: Central Square

MSFI COMMITTEE MEETINGS

MARCH

13 WED 5:30PM

DESIGN AREA 1: Main St. Streetscape

APRIL

24 WED 5:30PM

DESIGN AREA 2: Gilbo Ave./Railroad Sq.

MAY

08 WED 5:30PM

DESIGN AREA 3: Central Square



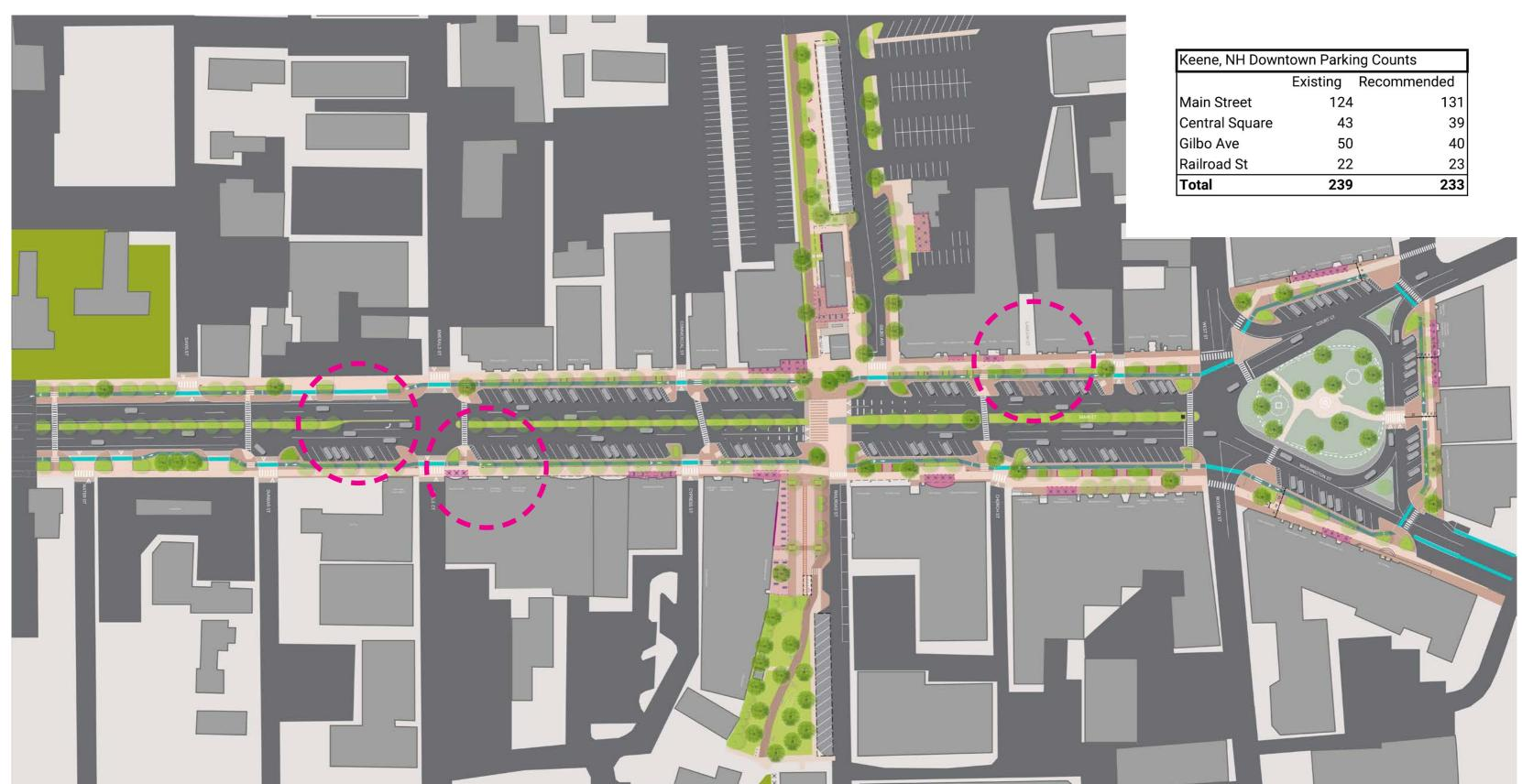
Workshop Stations

- Gilbo Avenue Design
- Railroad Square Design
- Sustainable Streetscape Design

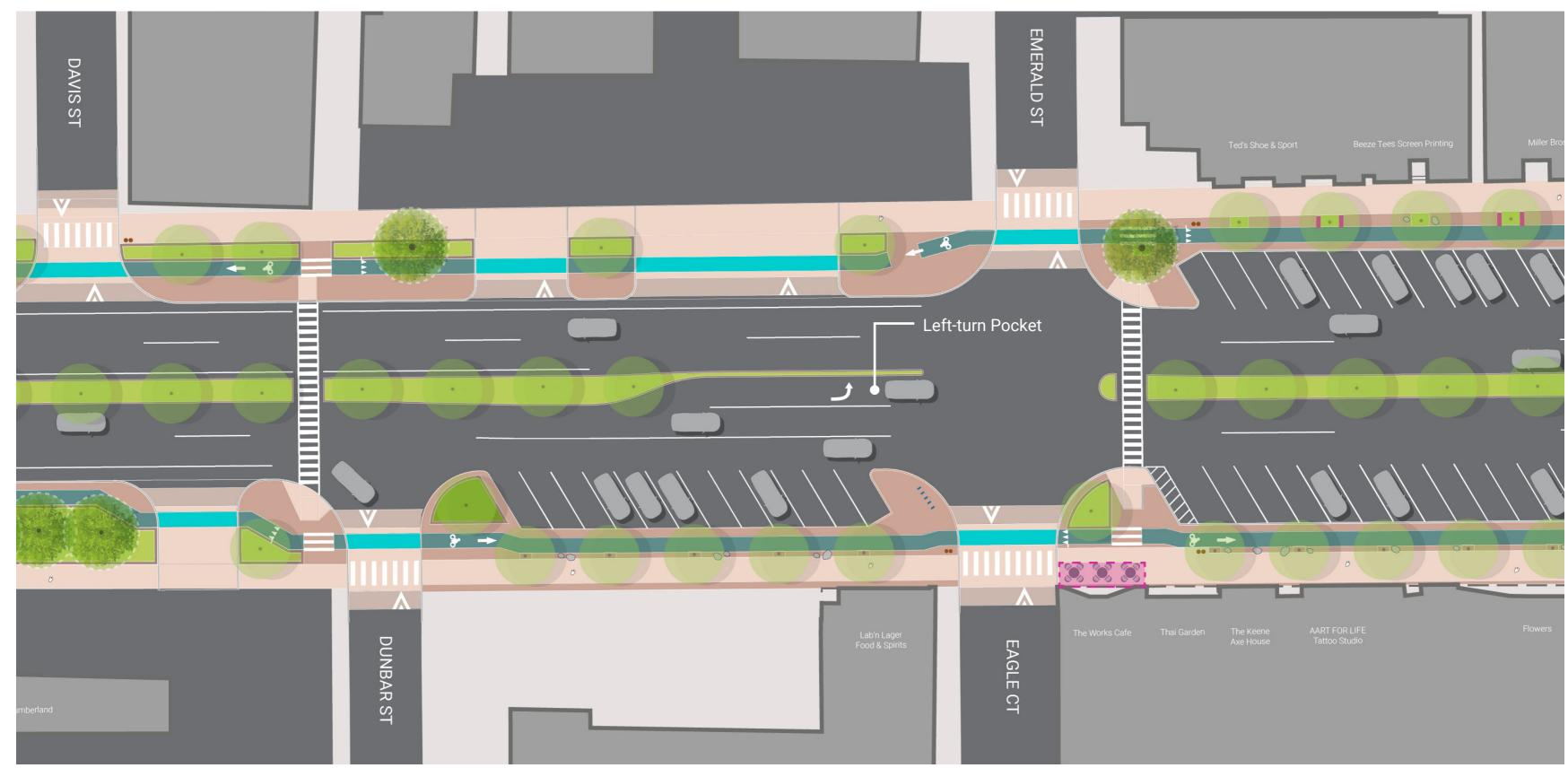




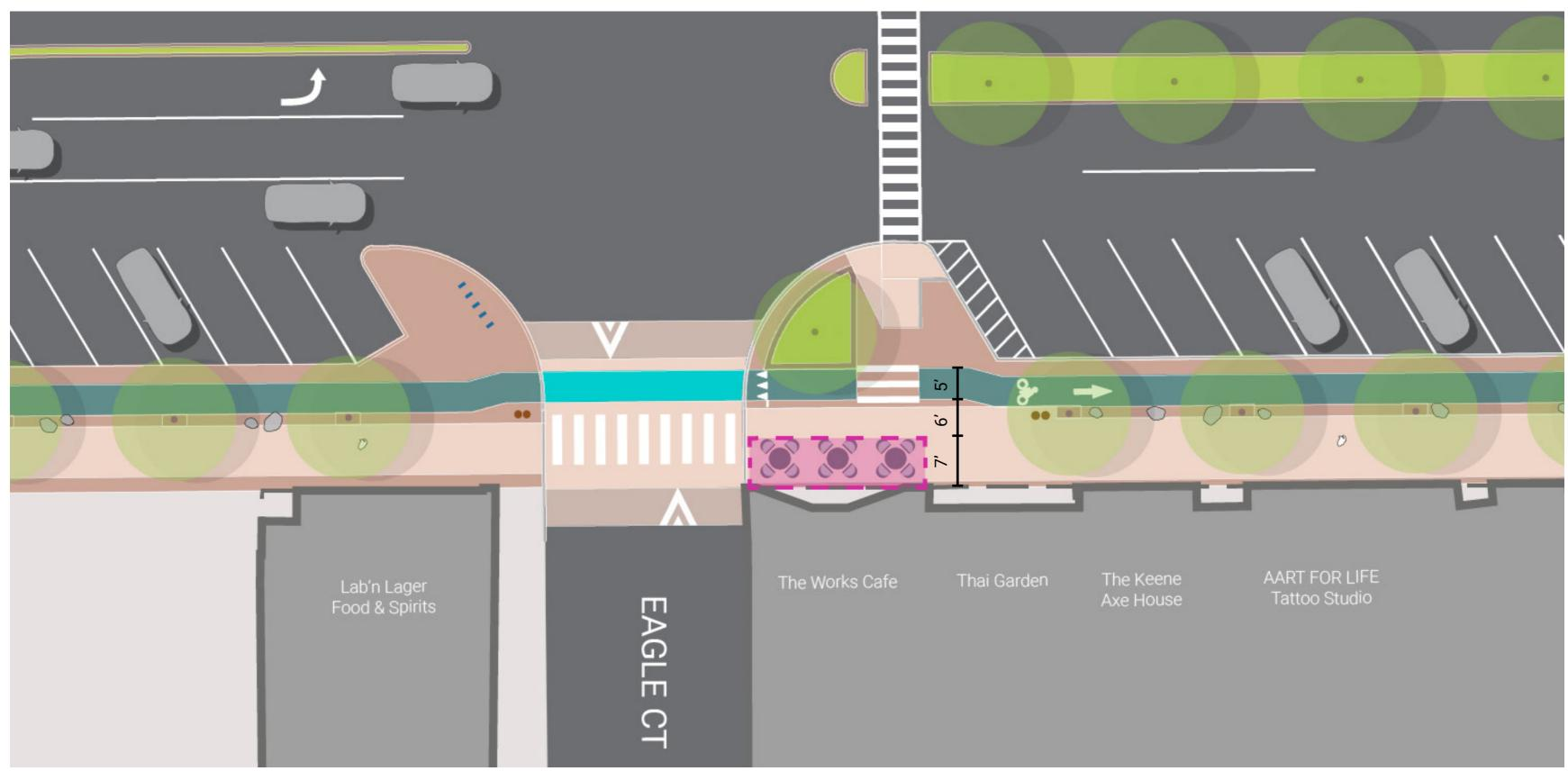
KEENE PHASE 2 | MAIN ST STREETSCAPE SITE RENDERING PLAN - OVERALL



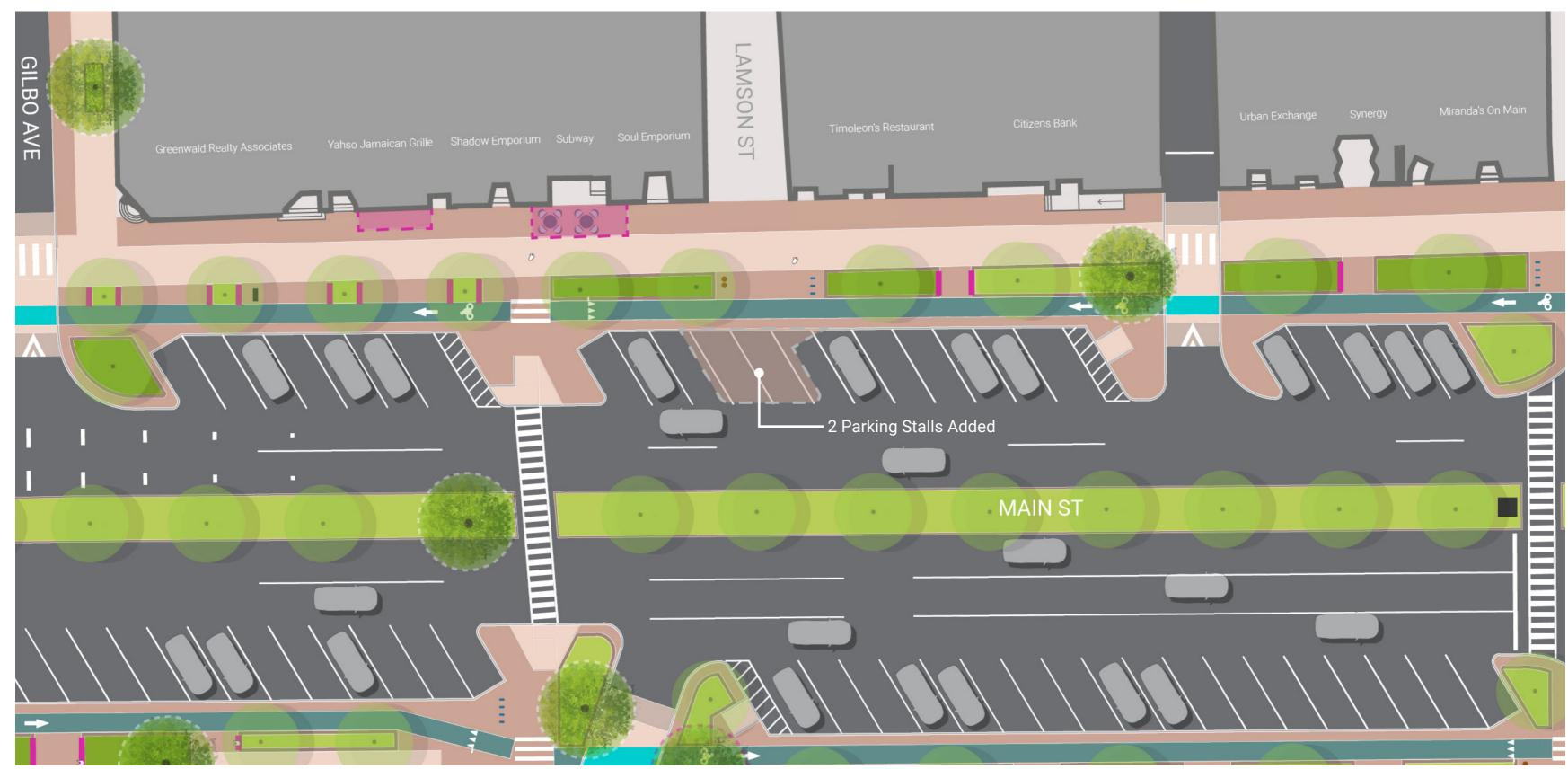
KEENE PHASE 2 | MAIN ST STREETSCAPE LEFT-TURN POCKET AT EMERALD ST



KEENE PHASE 2 | MAIN ST STREETSCAPE THE WORKS COMMERCE ZONE

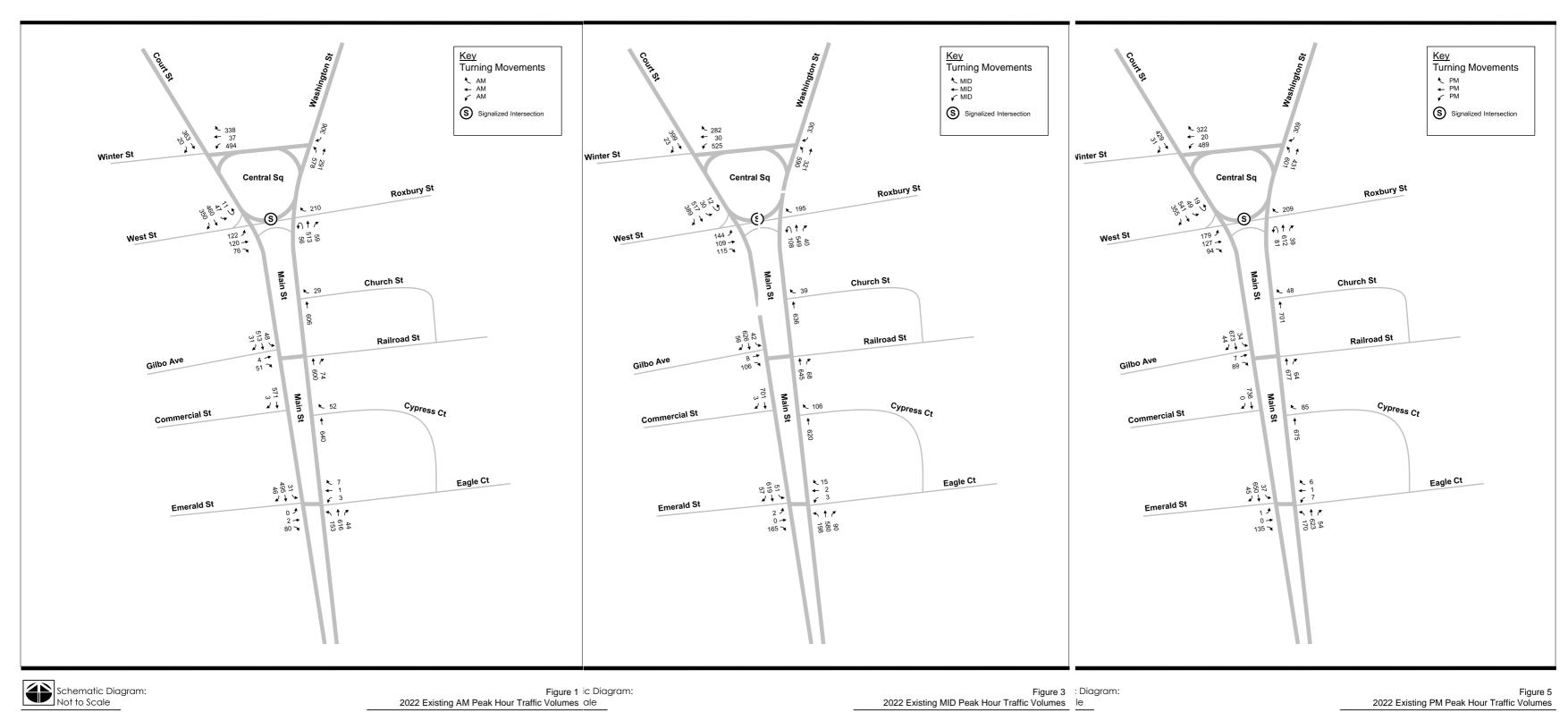


KEENE PHASE 2 | MAIN ST STREETSCAPE LAMSON ST CLOSURE



KEENE PHASE 2 | MAIN ST STREETSCAPE

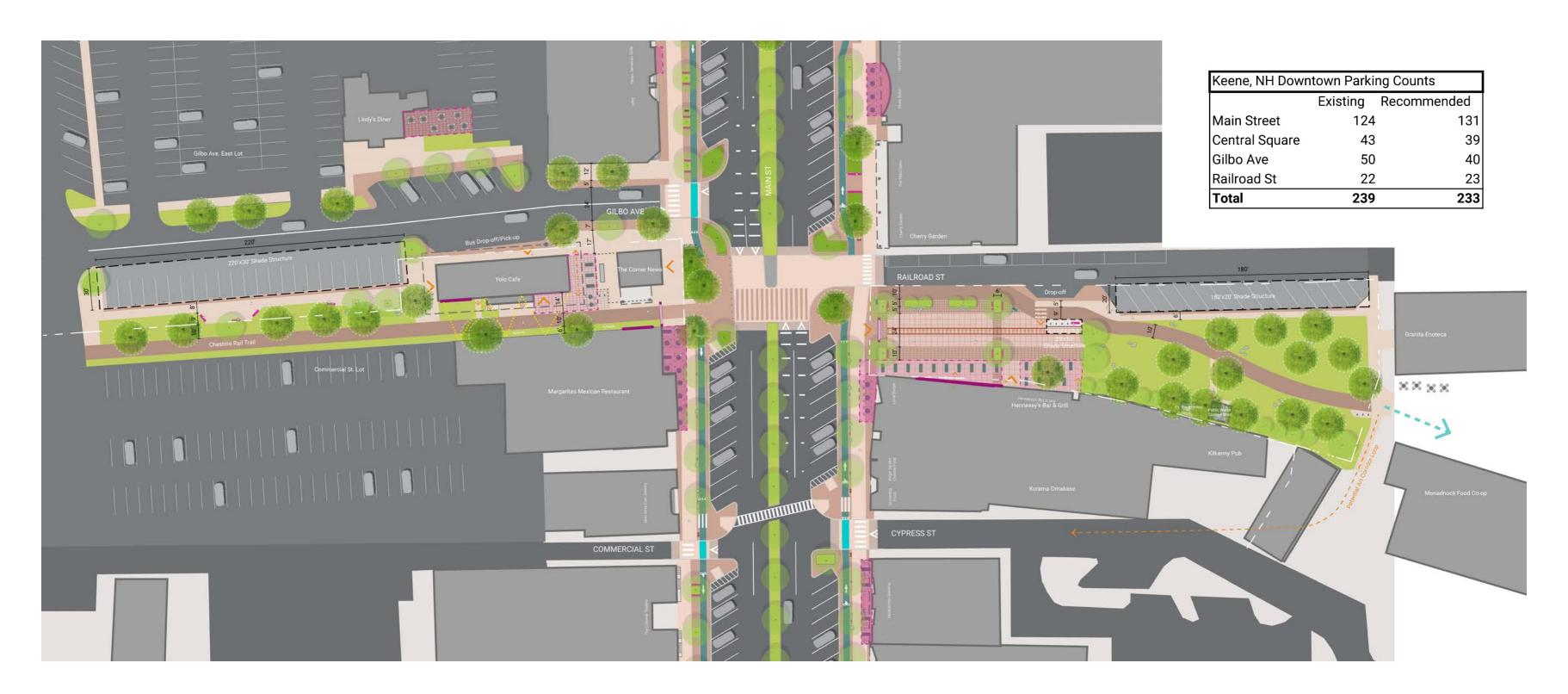
TRAFFIC VOLUME





April 24, 2024

KEENE PHASE 2 | GILBO AVE/RAILROAD SQ SITE PLAN - GILBO/RAILROAD



KEENE PHASE 2 | GILBO AVE **EXISTING TREE ASSESSMENT**



KEENE PHASE 2 | GILBO AVE PRECEDENT IMAGES - PUBLIC RESPONSE





















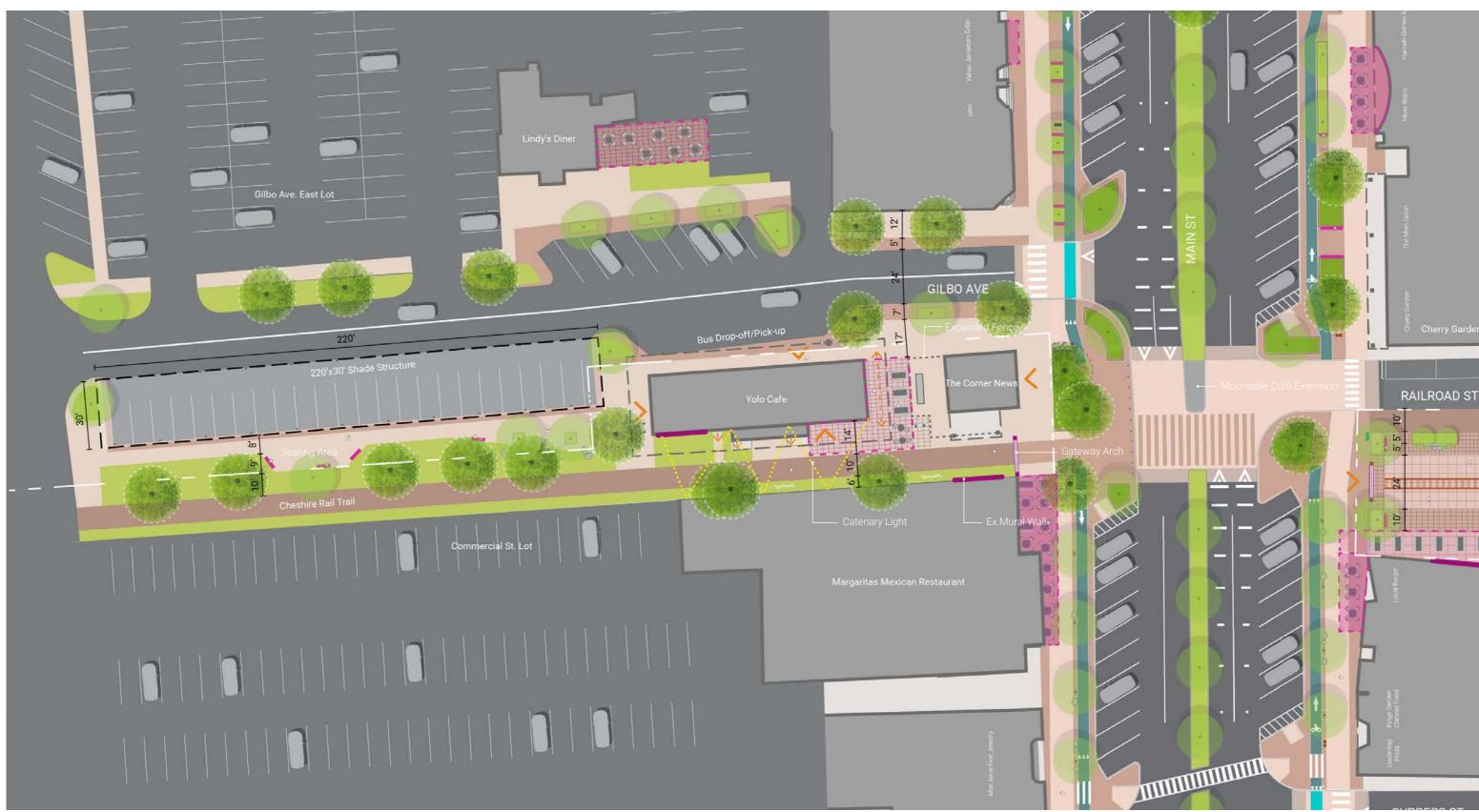






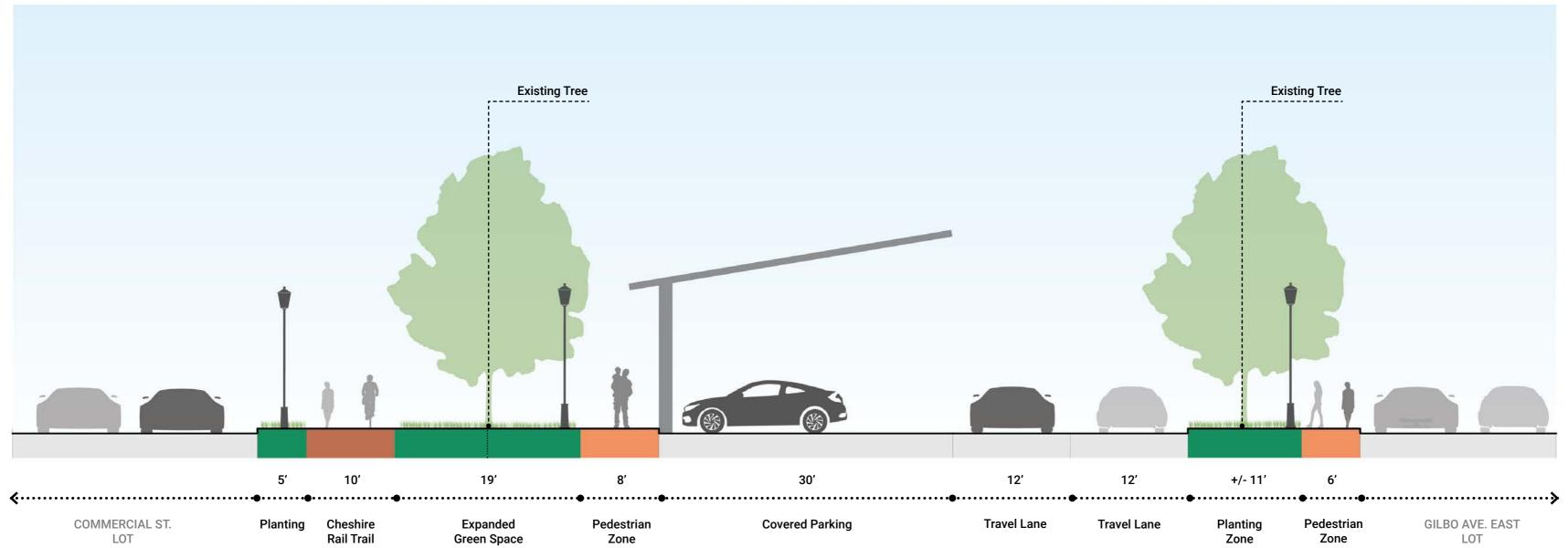


KEENE PHASE 2 | GILBO AVE RECOMMENDED OPTION



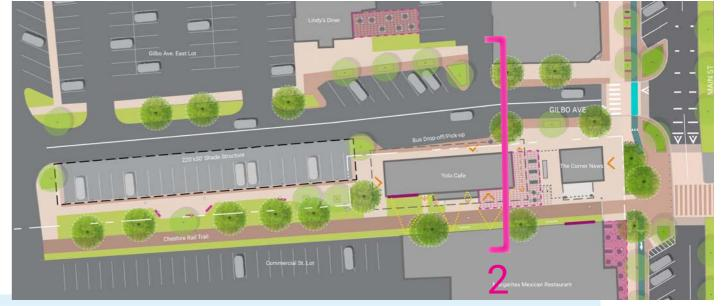
KEENE PHASE 2 | GILBO AVE CONCEPT SECTION 1

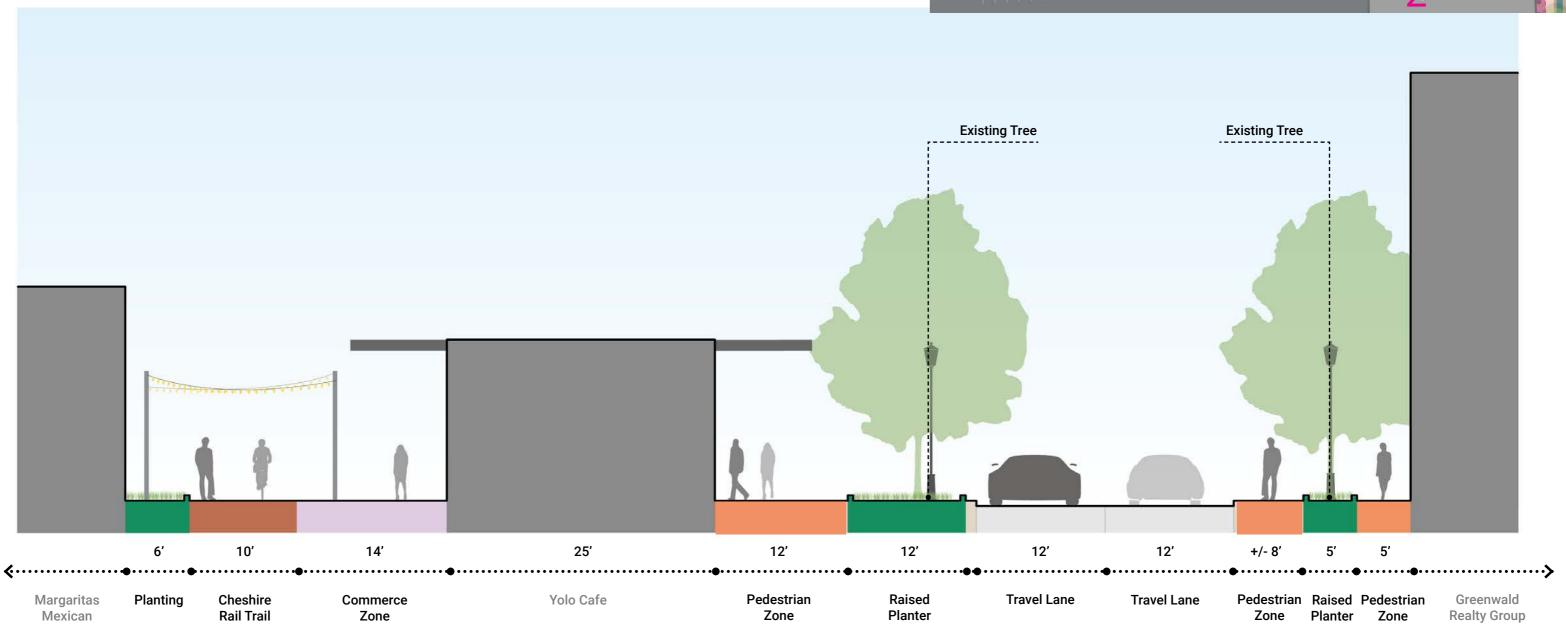






KEENE PHASE 2 | GILBO AVE CONCEPT SECTION 2







KEENE PHASE 2 | GILBO AVE PROGRAMMING MATRIX - ART/FARMER'S MARKET

ART/FARMERS' MARKET: 30-35 VENDORS | 3-6 TENTS



KEENE PHASE 2 | GILBO AVE PROGRAMMING MATRIX - FOOD EVENT

FOOD EVENT: 8-11 FOOD TRUCKS

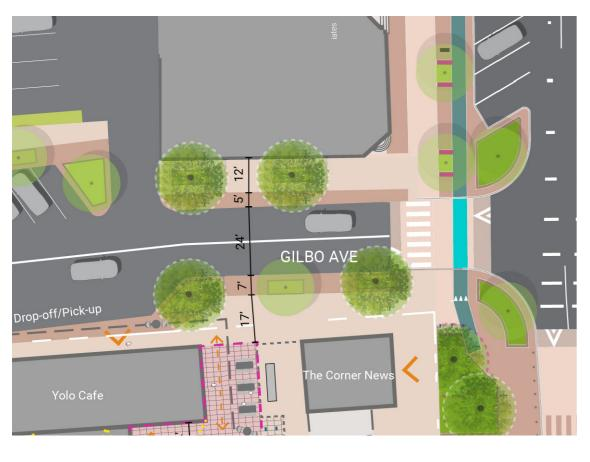


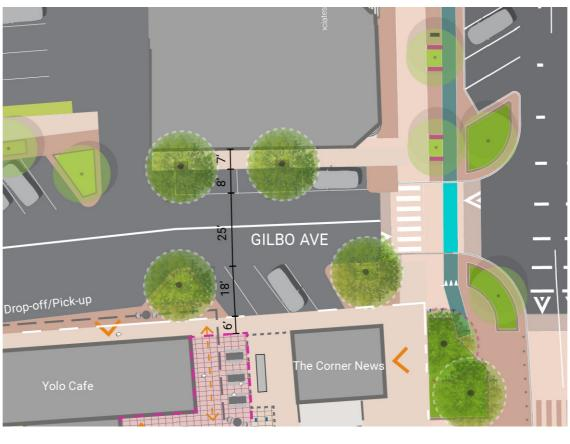


KEENE PHASE 2 | GILBO AVE PARKING OPTIONS

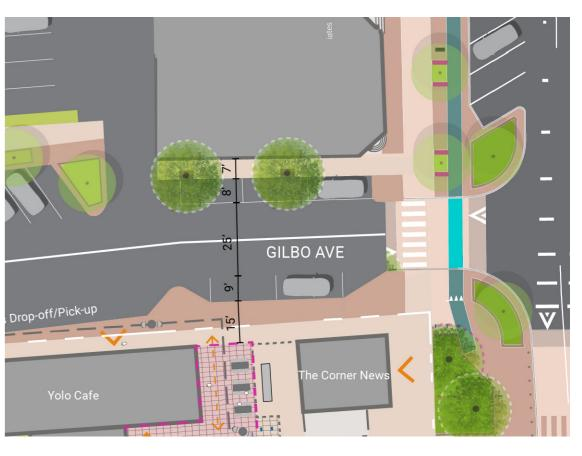
RECOMMENDED OPTION

ALTERNATIVE OPTION 2 - PARALLEL PARKING





ALTERNATIVE OPTION 1 - MAINTAIN EXISTING PARKING

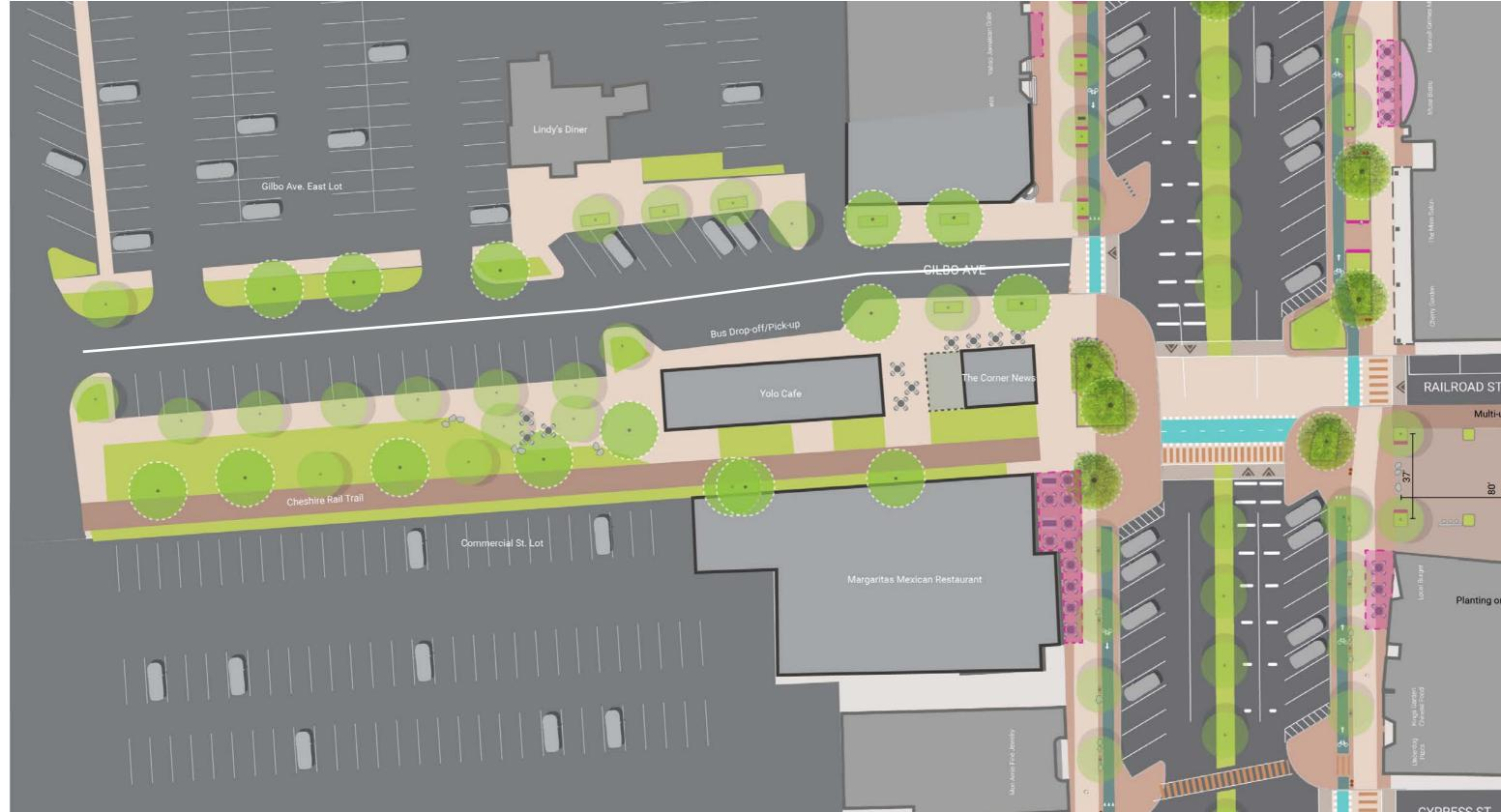


Existing Recommended Gilbo Ave Parking Count 50 40

Existing Recommended Gilbo Ave Parking Count 50 47

Existing Recommended Gilbo Ave Parking Count 50 45

KEENE PHASE 2 | GILBO AVE **ALTERNATIVE OPTION - MAXIMIZING GREEN SPACE**



KEENE PHASE 2 | GILBO AVE/RAILROAD SQ

PUBLIC WORKSHOP #2 SUMMARY

Gilbo Ave

- Positive feedback around raised intersection, solar parking structure, gateway structure, lighting, and bike racks
- Desire for keeping street parking for businesses
- Desire for public bathrooms and activating area between buildings for positive use



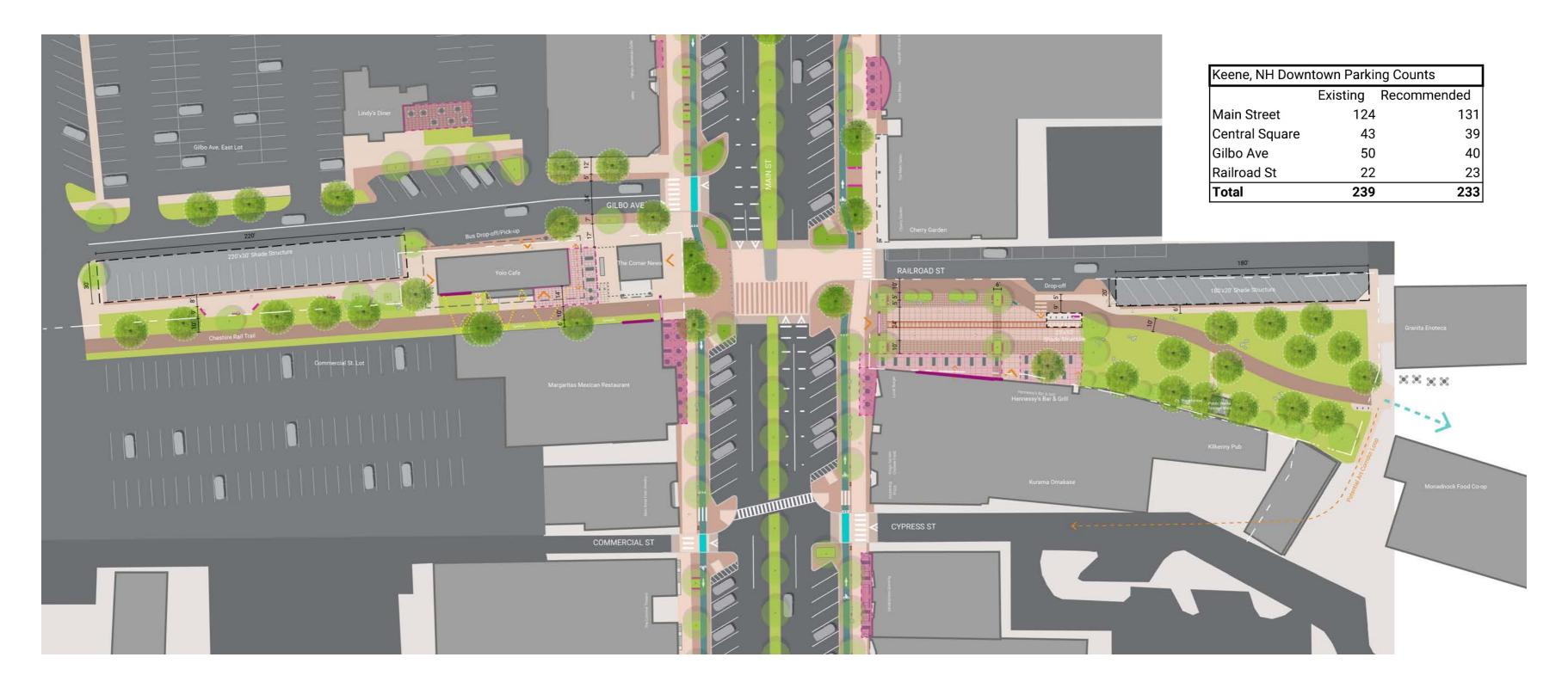
KEENE PHASE 2 | GILBO AVE/RAILROAD SQ

DESIGN DISCUSSION

Gilbo Ave

- Do you want to maintain parking spaces at intersection or remove to expand sidewalk/commerce space?
- Do you want covered /parking pavilion for flex space/solar opportunities?
- Do you want more permanent seating in public spaces?
- Do you want a gateway type structure to Gilbo Ave. amenities?
- Do you want to provide an option for covered bike parking in Gilbo plaza space?
- Do you want permanent catenary lighting?

KEENE PHASE 2 | GILBO AVE/RAILROAD SQ SITE PLAN - GILBO/RAILROAD





KEENE PHASE 2 | RAILROAD SQUARE PRECEDENT IMAGES - PUBLIC RESPONSE























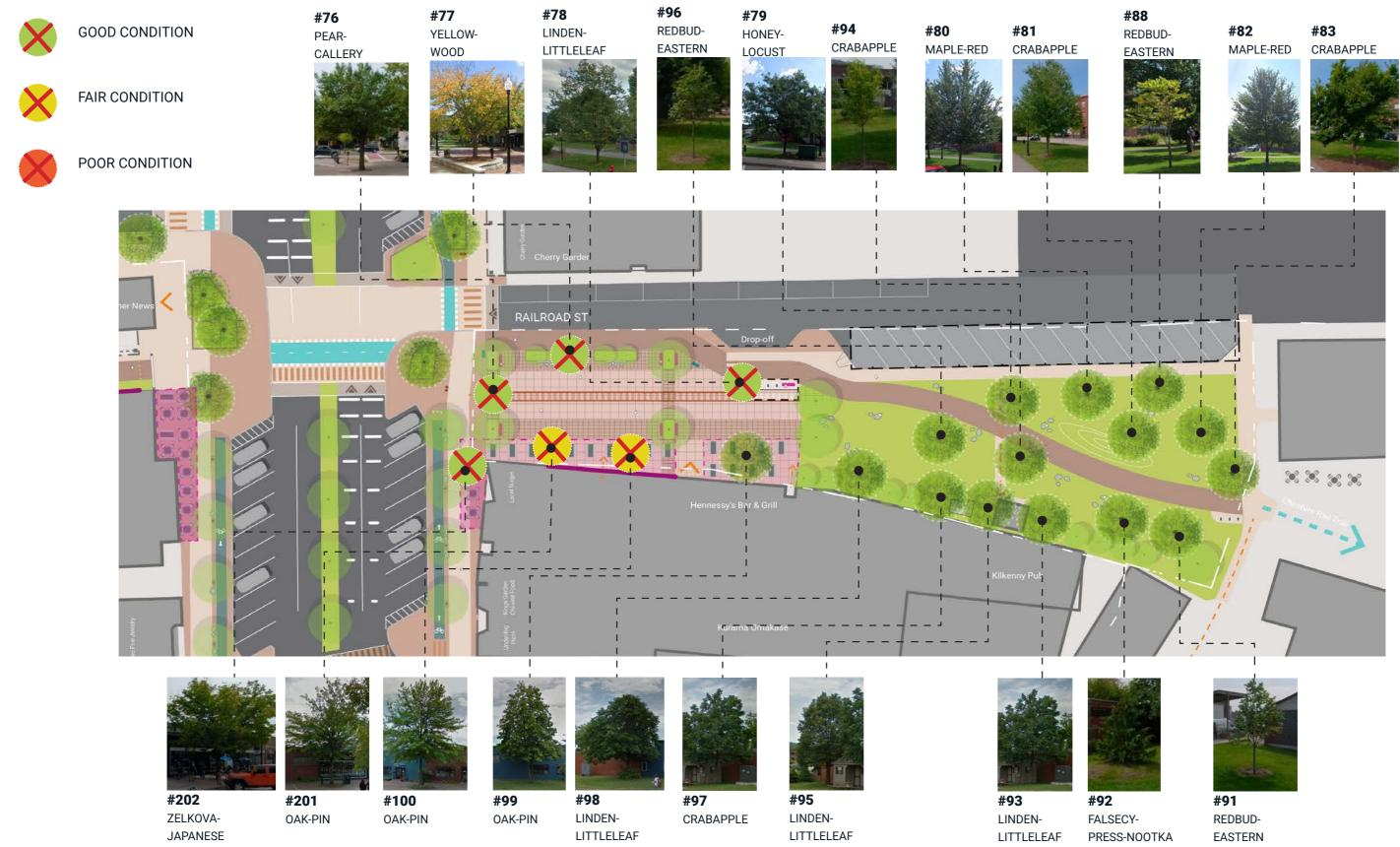







KEENE PHASE 2 | RAILROAD SQUARE

EXISTING TREE ASSESSMENT

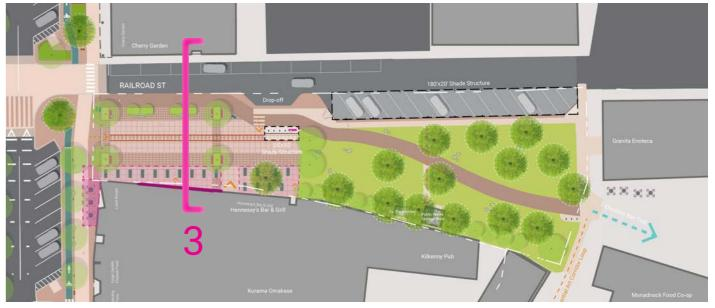


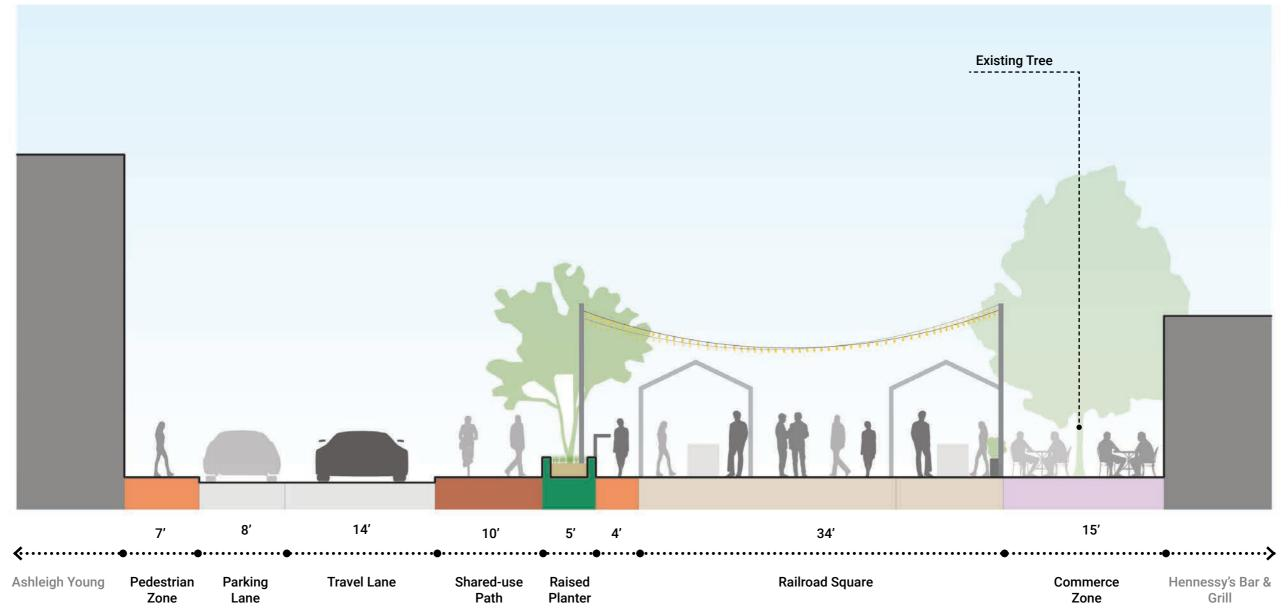


KEENE PHASE 2 | RAILROAD SQUARE RECOMMENDED OPTION



KEENE PHASE 2 | RAILROAD SQUARE CONCEPT SECTION 3 - EVENT







KEENE PHASE 2 | GILBO AVE PROGRAMMING MATRIX - ART/FARMER'S MARKET

ART/FARMERS' MARKET: 30-40 TENTS | 40-64 VENDORS | 400-600 PEOPLE



KEENE PHASE 2 | GILBO AVE PROGRAMMING MATRIX - FOOD EVENT

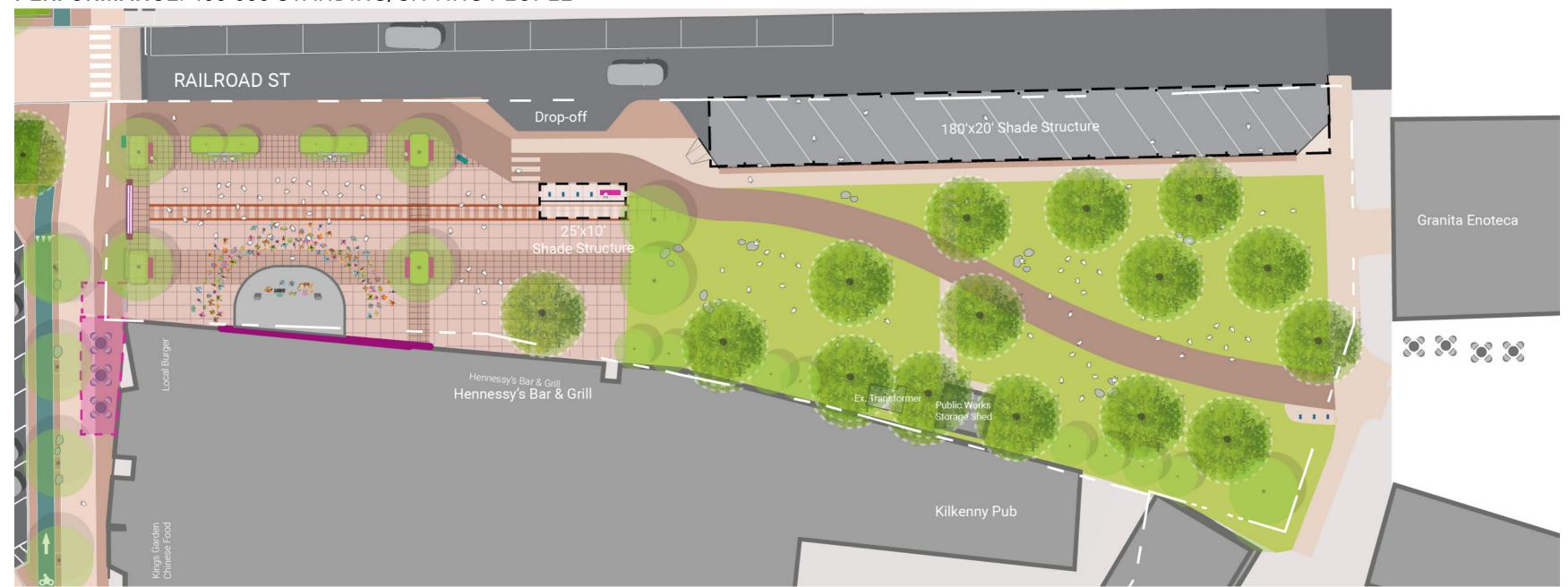
FOOD EVENT: 5-8 FOOD TRUCKS | 400-600 PEOPLE





KEENE PHASE 2 | GILBO AVE PROGRAMMING MATRIX - PERFORMANCE

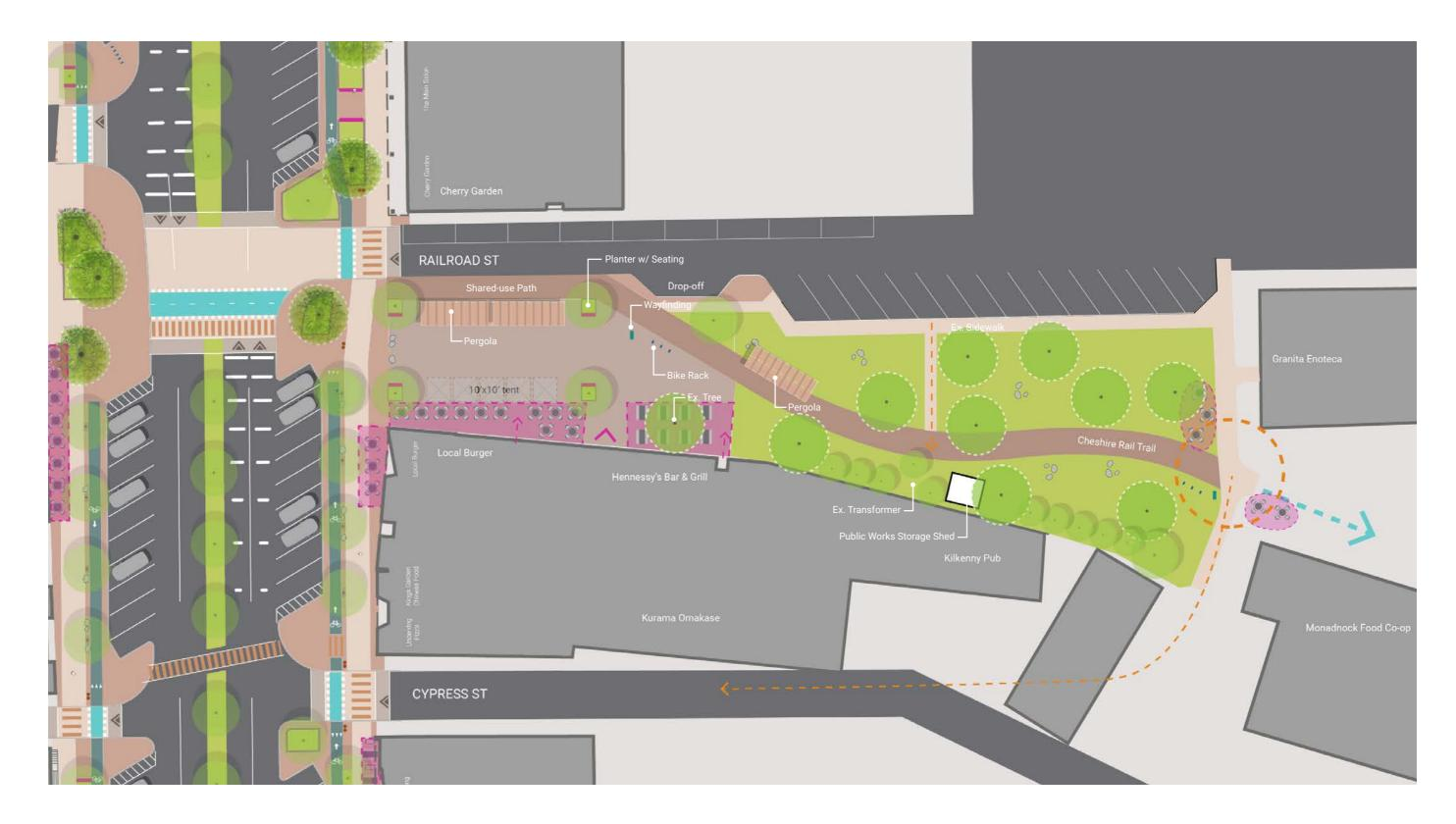
PERFORMANCE: 400-600 STANDING/SITTING PEOPLE



KEENE PHASE 2 | RAILROAD SQUARE ALTERNATIVE OPTION 1 - MINIMAL

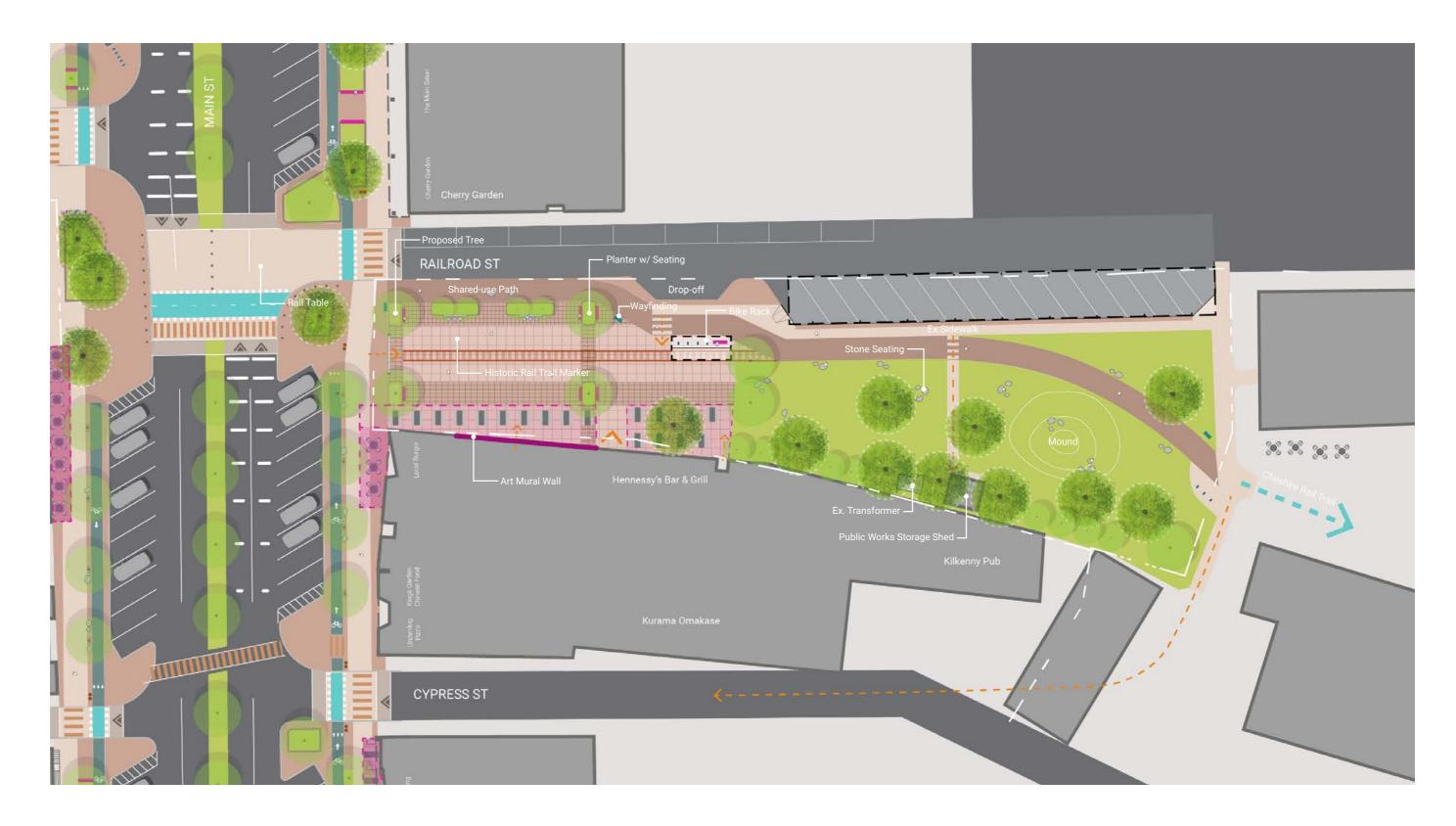


KEENE PHASE 2 | RAILROAD SQUARE ALTERNATIVE OPTION 2 - SHADE STRUCTURE



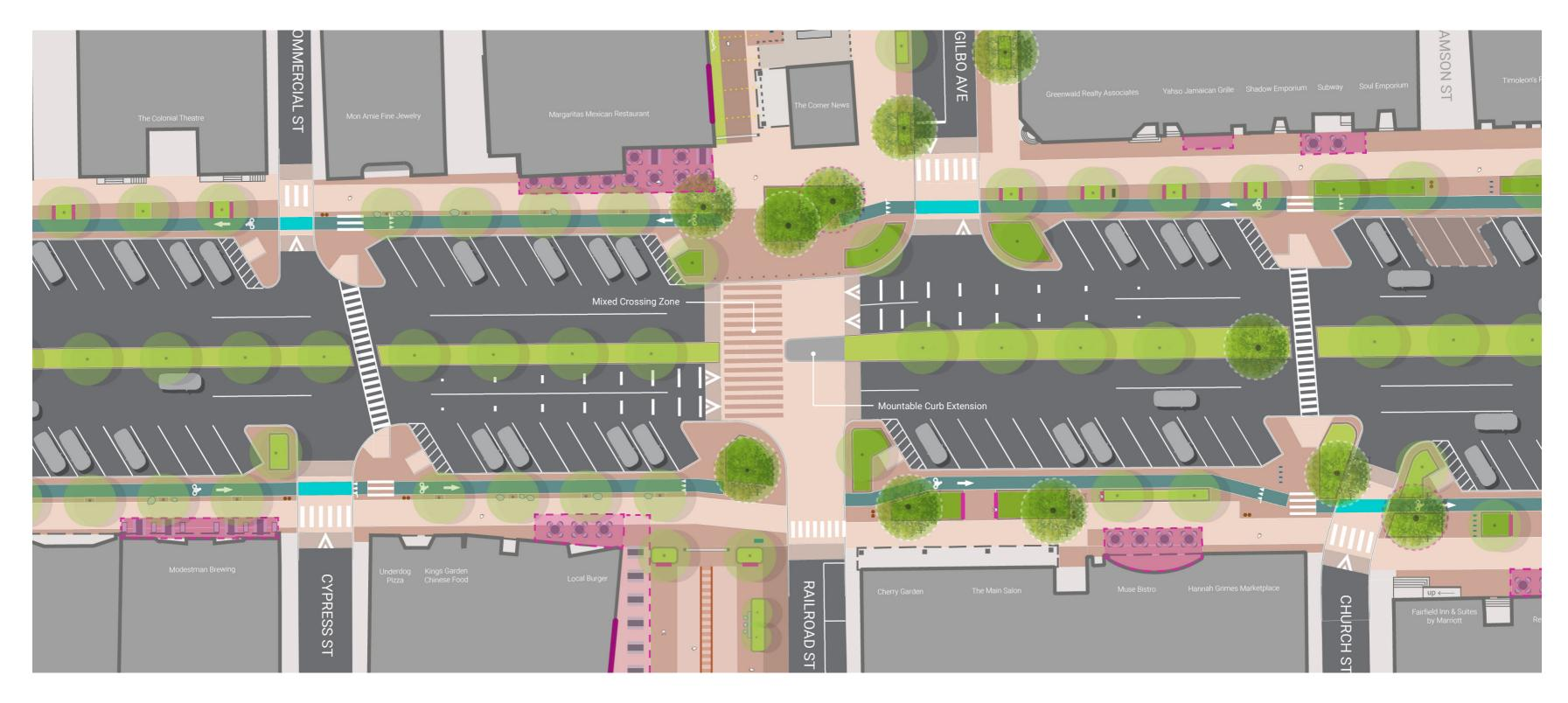


KEENE PHASE 2 | RAILROAD SQUARE ALTERNATIVE OPTION 3 - LARGER GREEN SPACE





KEENE PHASE 2 | MAIN ST STREETSCAPE REMOVAL OF LEFT TURN AT RAILROAD





KEENE PHASE 2 | GILBO AVE/RAILROAD SQ

PUBLIC WORKSHOP #2 SUMMARY

Railroad Square Design

- Positive feedback on event space to promote positive activities
- Positive feedback on outdoor dining zone for surrounding restaurants to help activate space
- Positive feedback around covered bike parking, pergola, catenary light, gateway structure, solar parking structure
- Support for integrating more art via mural, historic remnant, sculpture
- Concerns about cyclist/pedestrian conflict on shared-use path
- Concerns about bike lane transition from Gilbo through raised intersection to Railroad
- Concerns about visibitility at Main St/Railroad turning
- Desire for bollards at raised intersection
- Desire for clear signs of allowed bike zone
- Desire to maintain existing trees in green space and adding topography where feasible



KEENE PHASE 2 | GILBO AVE/RAILROAD SQ

DESIGN DECISION

Railroad Square

- Do you have a preference to the location of shared path?
- Do we want expanded commerce areas in RR Square?
- Do you want a mounded landscape area?
- Do we want a solar structure?
- If only one location is preferred, do you have a priority?
- Do you have a preference on material treatments in RR Square?
- Do you want a gateway type structure to the RR Square plaza?
- Do you want to provide an option for covered bike parking in RRS plaza?
- Do you want more permanent seating in public spaces?
- Should left turn access be maintained? This may require reducing the size of raised crosswalk.
- Should left turn access be used only by emergency vehicles? A mountable curb island can be provided.
- Do we want to relocate the Walldogs Informational Signage to improve view and safety of pedestrians crossing northbound on Railroad St?







KEENE PHASE 2 | MAIN STREET STREETSCAPES

SUSTAINABLE PRECEDENTS - PUBLIC RESPONSE



KEENE PHASE 2 | MAIN STREET STREETSCAPES


SUSTAINABLE PRECEDENTS - PUBLIC RESPONSE





Union Square, Somerville, MA

Source: National Association of City Transportation Officials https://nacto.org/publication/urban-street-stormwater-guide/stormwater-elements/green-infrastructure-configurations/stormwater-curb-extension/



Metal extension inlet structure provides a wide opening for stormwater flow



A grated inlet prevents large floatable trash



Bioswale separates sidewalks from bike lanes and vehicular traffic



An angled curb cut with a graded

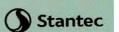


Bioretention cell in sidewalk with seating along a commercial corridor



Keene Downtown Infrastructure Project

SUSTAINABLE STREETSCAPE PRECEDENTS





KEENE PHASE 2 | GILBO AVE/RAILROAD SQ

PUBLIC WORKSHOP #2 SUMMARY

Sustainable Streetscape Design

- Positive feedback on sustainable strategies
- Concerns about solar light post conflicting with mature trees



KEENE PHASE 2 | GILBO AVE/RAILROAD SQ NEXT STEPS

DESIGN REVIEW WORKSHOPS

MARCH

06 WED 3-4:30PM & 5:30-7PM

DESIGN AREA 1: Main St. Streetscape

APRIL

10 WED 3-4:30PM & 5:30-7PM

DESIGN AREA 2: Gilbo Ave./Railroad Sq.

MAY

01 WED 3-4:30PM & 5:30-7PM

DESIGN AREA 3: Central Square

AT Keene Recreation Center 312 Washington St., Room 14

MSFI COMMITTEE MEETINGS

MARCH

13 WED 5:30PM

DESIGN AREA 1: Main St. Streetscape

APRIL

24 WED 5:30PM

DESIGN AREA 2: Gilbo Ave./Railroad Sq.

MAY

08 WED 5:30PM

DESIGN AREA 3: Central Square

City Hall, Council Chambers scan live-streaming QR code:

